United Nations Group Of Experts On Geographical Names

Rudolph MATINDAS, Indonesia or William WATT, Australia

Key words: place names, UNGEGN

SUMMARY

UNGEGN

Discussing the strategic aims of UNGEGN and its divisional structure, future direction, and the benefits of a place naming program.

This will include a summary of

- o the social and financial benefits of a place naming program
- o development of international protocols and standards
- o support from UNGEGN for jurisdictional programs

It will also outline some of the recent achievements on both a world and divisional perspective.

United Nations Group Of Experts On Geographical Names

Rudolph MATINDAS, Indonesia or William WATT, Australia

1. INTRODUCTION

In 1948 during debates in the United Nations Economic and Social Council (ECOSOC), the problem of standardization of geographical names was raised, particularly with regard to cartographic services provided within ECOSOC.

I am assuming that the impacts caused by the lack of standadised place names was recognised. The concept of place names being easily identified with a particular place without confusion or ambiguity was seen as an important aspect of effective communication on both international and national arenas.

From this humble begining the United Nations Group of Experts on Geographical Names (UNGEGN) began.

UNGEGN is tasked with:

- Encouraging countries that do not have name standardization mechanisms, databases (digital or manual) or national gazetteers;
- Supporting the development of single Romanization systems for languages with other forms of script;
- Encouraging the dissemination and wider use of nationally authorized names;
- Developing of communication and training tools

As can be noticed, the role of UNGEGN is one of supporting and encouraging these efforts at a national level. UNGEGN has no decision making or compelling ability, but does provide a very effective forum where best practice methodologies and direction can be presented, reviewed, adapted and adopted at the national level.

In summary, UNGEGN is a group of place names experts, cartographers, surveyors, linguists, historians and geographers who work together in a spirit of cooperation to assist each other develop, maintain and improve the process of standardizing place names.

2. STANDARDIZATION BENEFITS

What is standardization of place names?

A brief summary of what can be a complex issue is that it is the methods used within a country to:

TS 7I - Geographical Names Rudolph Matindas or William Watt United Nations Group Of Experts On Geographical Names

2/7

- Record existing place names this can include such issues as the identification of authoritative sources, method of spelling, Romanization of non-roman scripts, feature types, relationships between generic terms and the specific names, transliteration of non written languages.
- Creation of new names covering such issues of effective consultation methods, education and implementation.
- Legislation and Ministerial involvement.
- Office management and structures covering such areas as central or regional structures, jurisdiction within agencies.
- Dissemination of information both internal and international, including use on mapping, database structures, web based applications and signage.

There is a significant range of functioning models used throughout the world for place names standardization. The only requirement is that the process works for the community.

On the basis that a country has a standard method aimed at accomplishing those areas outline above, then benefits to a wide range of areas, including:

- Heritage retention and revitalisation;
- Trade and commerce;
- Population censuses and national statistics;
- Property rights and cadastre;
- Urban and regional planning;
- Environmental management sustainable development and conservation;
- Natural disaster relief, emergency preparedness and receipt of aid;
- Security strategy and peacekeeping operations;
- Search and rescue operations;
- Map and atlas production;
- Automatic navigation;
- Tourism ;
- Communications, including postal and new services

3 INTERNATIONAL PROTOCOLS AND STANDARDS

As mentioned above, UNGEGN has no mandate to compel any country to establish a place names standardization process, follow a particular protocal or adopt a particular method.

To accomplish its mandate, UNGEGN follows the method summarised below:

- Each 5 years a major conference is held, the last in New York in 2007. The next one in 2012. The conferences provide an opportunity to:

TS 7I - Geographical Names

3/7

Rudolph Matindas or William Watt

United Nations Group Of Experts On Geographical Names

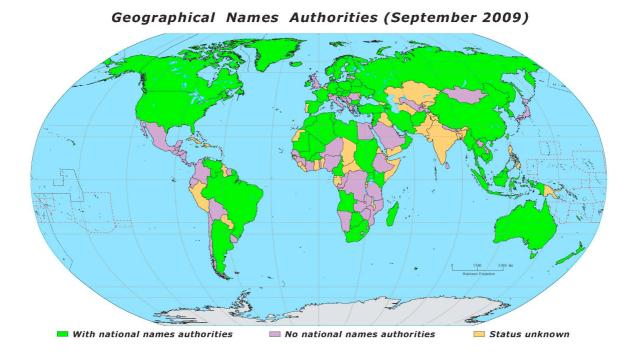
- Present reports on progress of particular projects, emerging technologies, new initiatives and emerging trends and discuss the issues raised.
- o Network with other counties facing similar issues.
- Attend meetings of working groups.
- During the 9 United Nations Conferences on the Standarisation of Geographical Names, over 150 resolutions have been passed, covering the following subjects:
 - 1. Standardization of Geographical Names
 - 2. United Nations Group of Experts on Geographical Names
 - 3. International Cooperation in the Standardization of Geographical Names
 - 4. Toponymic Guidelines for Map and Other Editors
 - 5. National Standardization
 - 6. Regional Meetings
 - 7. Education and Training in Treatment of Geographical Names
 - 8. Terminology, including Glossaries
 - 9. List Country Names
 - 10. Preparation of Gazetteers
 - 11. Bibliographies
 - 12. Exchange of Experience
 - 13. Automated Data Processing / Digital Data
 - 14. Exonyms
 - 15. Romanization
 - 16. Romanization by Languages
 - 17. Maritime and Undersea feature Names
 - 18. Names of Features Beyond a Single Sovereignty
 - 19. Extraterrestrial Feature Names
 - 20. Geographical Names from Unwritten Languages
 - 21. Manual of National Name Standardization
 - 22. Aids to Pronunciation
 - 23. Minority Languages
 - 24. Physiographic Names
 - 25. Geographical Names on Tourist Maps
- These resolutions form a what can be termed best practice guidelines. Not all are applicable to every country, but from my experiece, most of us can, in some way, use at least 70% of the direction contained in them.
- Between the conferences, UNGEGN usually meet in three sessions, the purpose of which is to chart the progress of the implementation of resolutions. Again, there are opportunities to present papers on these topics and to network effectively with others
- To facilitate the work, UNGEGN has established geographic or linguistic divisions and working groups and to focus on particular issues.

- o There are currently 23 divisions, as listed below − a countries can belong to more that one division if applicatple:
 - 1. Africa Central Division
 - 2. Africa East Division
 - 3. Africa South Division
 - 4. Africa West Division
 - 5 Arabic Division
 - 6. Asia East Division (other than China)
 - 7. Asia South-East and Pacific South-West Division
 - 8. Asia South-West Division (other than Arabic)
 - 9. Baltic Division
 - 10. Celtic Division
 - 11. China Division
 - 12. Dutch- and German-speaking Division
 - 13. East Central and South-East Europe Division
 - 14. Eastern Europe, Northern and Central Asia Division
 - 15. East Mediterranean Division (other than Arabic)
 - 16. French-speaking Division
 - 17. . India Division
 - 18 Latin America Division
 - 19. Norden Division
 - 20. Portuguese-speaking Division
 - 21. Romano-Hellenic Division
 - 22. United Kingdom Division
 - 23. USA/Canada Division
- There are 10 working groups, providing an ongoing forum to focus on a particular issue, as follows:
 - 1. Working Group on Country Names
 - 2. Working Group on Toponymic Data Files and Gazetteers
 - 3. Working Group on Toponymic Terminology
 - 4. Working Group on Publicity and Funding
 - 5. Working Group on Romanization Systems
 - 6. Working Group on Training Courses in Toponymy
 - 7. Working Group on Evaluation and Implementation
 - 8. Working Group on Exonyms
 - 9. Working Group on Pronunciation
 - **10.** Working Group on the Promotion of Recording and Use of Indigenous, Minority and Regional Language Group Geographical Names

The organisational structure and resolutions are the backbone of the work to achive international stadardization through national stadardisation programs.

Further information on both the structure and resolutions can be found on the UNGEGN website at http://unstats.un.org/unsd/geoinfo/about us.htm.

The success of this effort can be best shown by the atteahed map, showing thos countries that have established a national names authority to oversee ther standardization efforts.



4. SUPPORT FROM UNGEGN FOR JURISDICTIONAL PROGRAMS

As mentioned above, involvment with UNGEGN by those countries with an estbalished national standardization process provides a forum for the sharing of ideas and keeping curent with emerging thechnologies and issues. Exchange of information is not limited to the conferences or UNGEGN sessions, but is available at all times through both the formal structures of divisions and working groups and the informal networking contacts.

I have found these level of support very valuable for a range of issues faced in Australia. To be able to contact other throught the world who are facing simmilar issues to discuss aspects of solutions and possible directions.

For those countries without a national standardization process, or whose program is not functioning effectively, these is a range of other support mechanisms available.

UNGEGN has produced a range of publications aimed at assisting jurisdictions. A full list of these publications is availabe on the web site, but or particular interest for the purpose of creation of a national standardization program and the training of staff are the following two publications:

- Manual for the National Standardization of Geographical Names
- Technical Reference Manual for the Standarisation of Geographical Names

TS 7I - Geographical Names Rudolph Matindas or William Watt United Nations Group Of Experts On Geographical Names 6/7

In addition to these publications, there is also a possibility of face to face training sessions being organised by application to the Working Group on Training Courses on Toponymy (web site http://toponymycourses.geog.uu.nl/)

5. CONCLUSION

Within Australia, the States and Territories all have jurisdictional programs to standardize geographical names, some in operation since the early 1900's. The national committee has been in established since the early 1980's. We do regard ourselves as having a high degree of understanding and abilities in relation to the processes for managing geographical names.

However, the involvement within UNGEGN has added considerably to our understanding of process, other options available for methods of approaching current and emerging issues and provided support from the international forum for the policies, procedures and guidelines we have developed internally.

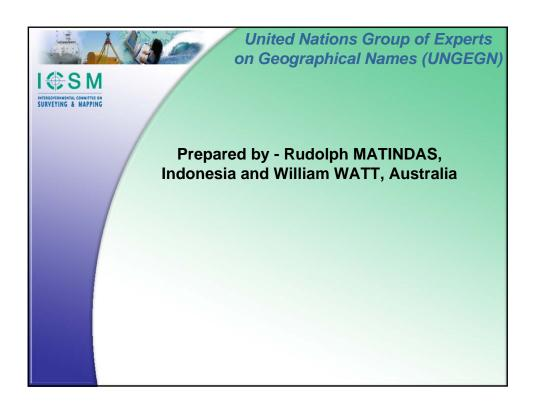
I would strongly recommend that any country become involved with UNGEGN. The greater degree of understanding and expertise available with in a country will have a direct bearing of the financial and heritage benefits gained from a national standardization program.

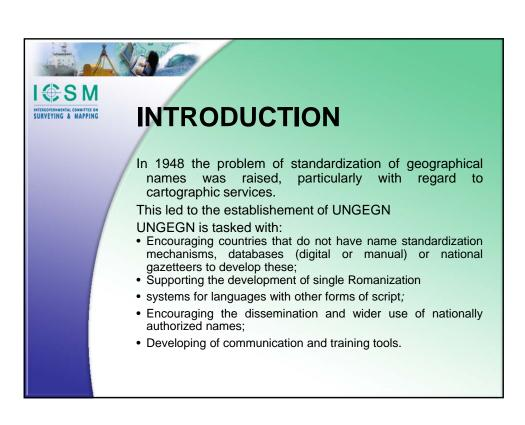
REFERENCES

United Nations Group of Experts on Geographical Names - Consistent Use of Place Names

CONTACTS

Mr William Watt
Land Services Group, Department of Transport, Energy And Infrastructure
Level 2, 101 Grenfell Street
Adelaide, South Australia, 5000
AUSTRALIA
Tel. +61 8 8204 8522
Fax + 61 8 226 3990
Email: william.watt@sa.gov.au







What is UNGEGN?

UNGEGN is not:

- · Decision making body.
- Agency to compel countries to follow a particular path.


UNGEGN is:

- A forum where best practice methodologies and direction can be presented, reviewed, adapted and adopted at the national level.
- A group of place names experts, cartographers, surveyors, linguists, historians and geographers who work together in a spirit of cooperation to assist each other develop, maintain and improve the process of standardizing place names.

















SUPPORT FROM UNGEGN FOR JURISDICTIONAL PROGRAMS

For countries with an established program:

- •Forum for:
 - Sharing of ideas
 - Keeping curent with emerging thechnologies and issues
- •Available through:
 - Conferences
 - UNGEGN sessions
 - Formal structures of divisions and working groups
 - Informal networking contacts.



SUPPORT FROM UNGEGN FOR JURISDICTIONAL PROGRAMS

For countries without a working established program:

- Publications:
 - Manual for the National Standardization of Geographical Names
 - Technical Reference Manual for the Standarisation of Geographical Names
- Training sessions (Working Group on Training Courses on Toponymy - web site http://toponymycourses.geog.uu.nl/)